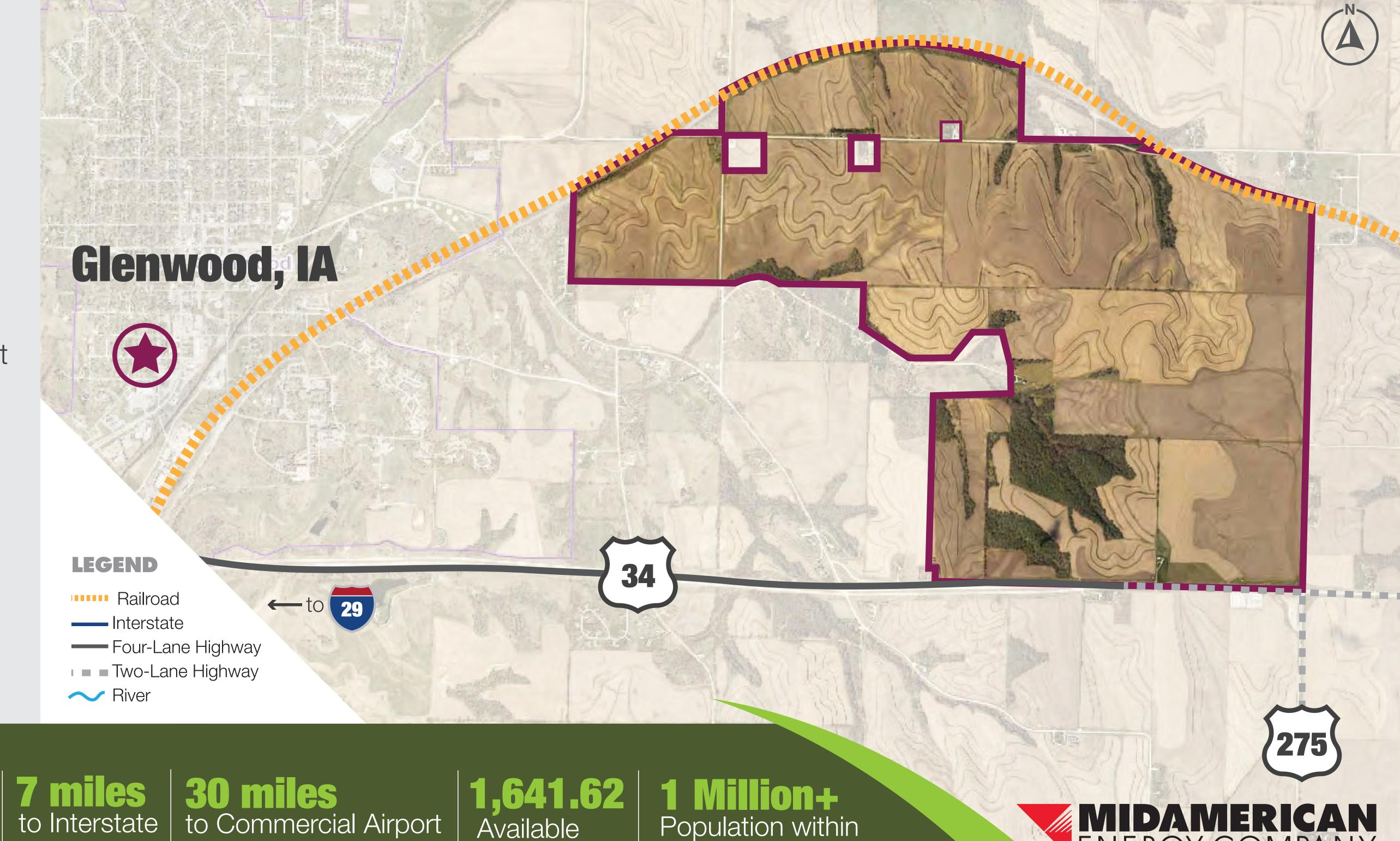


YOUR OGREENADVANTAGE IN AMERICA'S HEARTLAND

# Mills Crossing Certified Mega Site

- > Ready for industrial development
- > Served by railroad and four-lane highway
- Minutes from major interstate networks
- Served by renewable energy benefits provided at no cost
- > 11th lowest electric rates in the United States



On site On site Railroad

Four-Lane Highway

Available Acres

Population within 60-Minute Drive





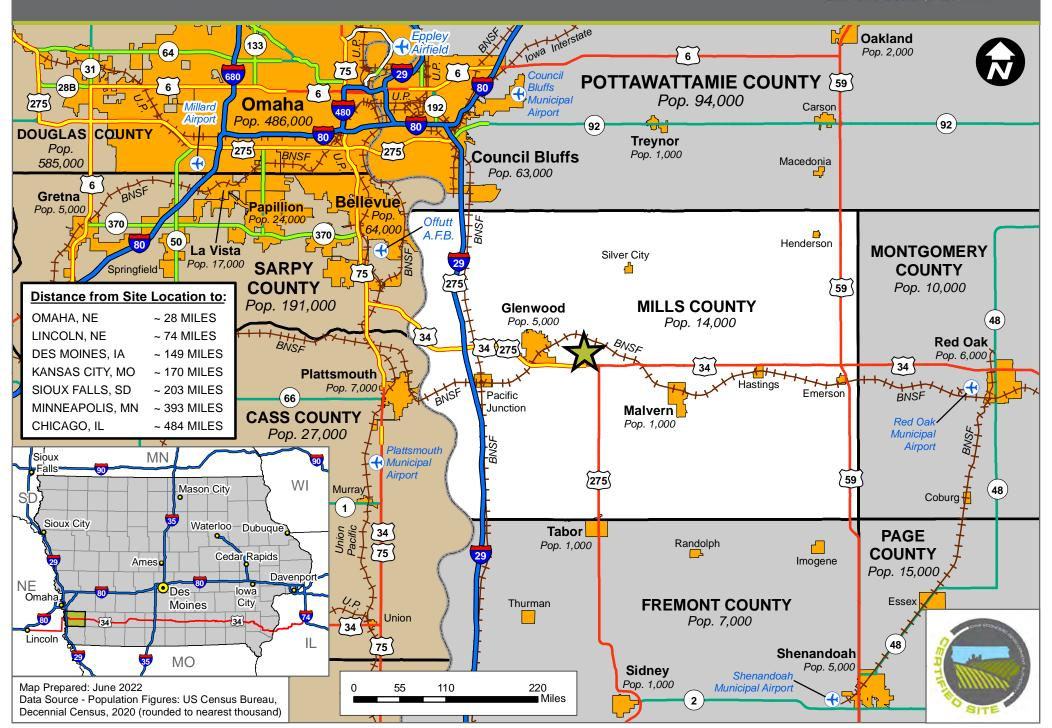
20 miles to Omaha

140 miles to Des Moines 165 miles to Kansas City 380 miles to Minneapolis 420 miles to St. Louis 485 miles to Chicago 550 miles to Denver



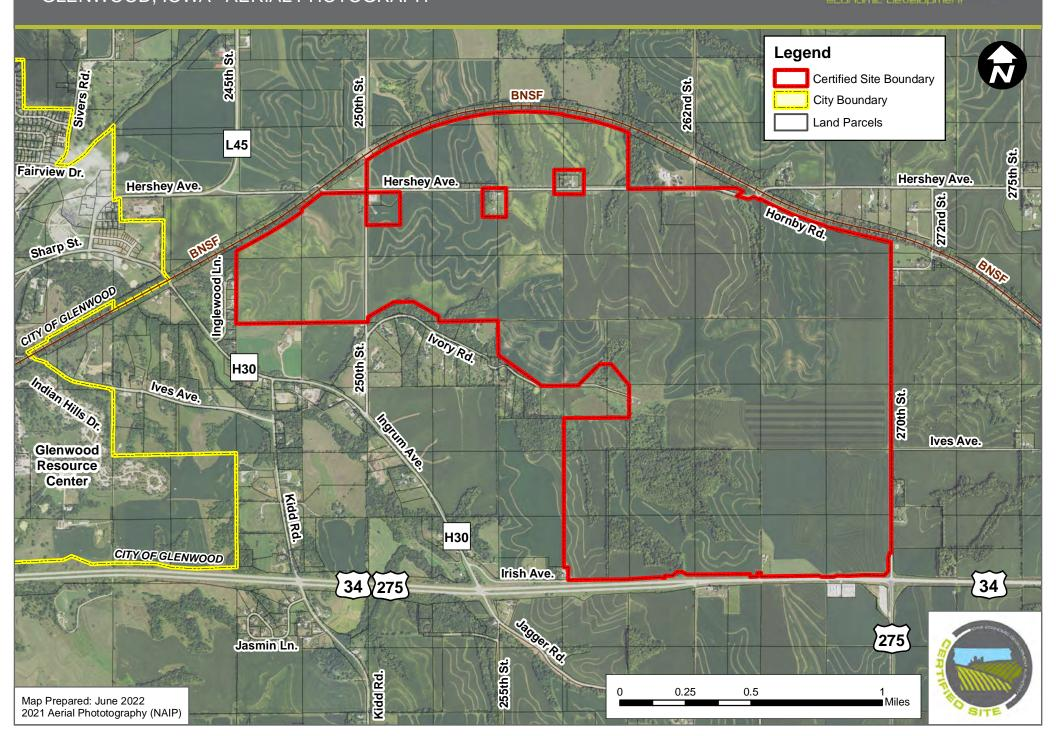
### MILLS CROSSING MEGA SITE (1,641.62 ACRES) GLENWOOD, IOWA - GENERAL LOCATION MAP





#### MILLS CROSSING MEGA SITE (1,641.62 ACRES) GLENWOOD, IOWA - AERIAL PHOTOGRAPH

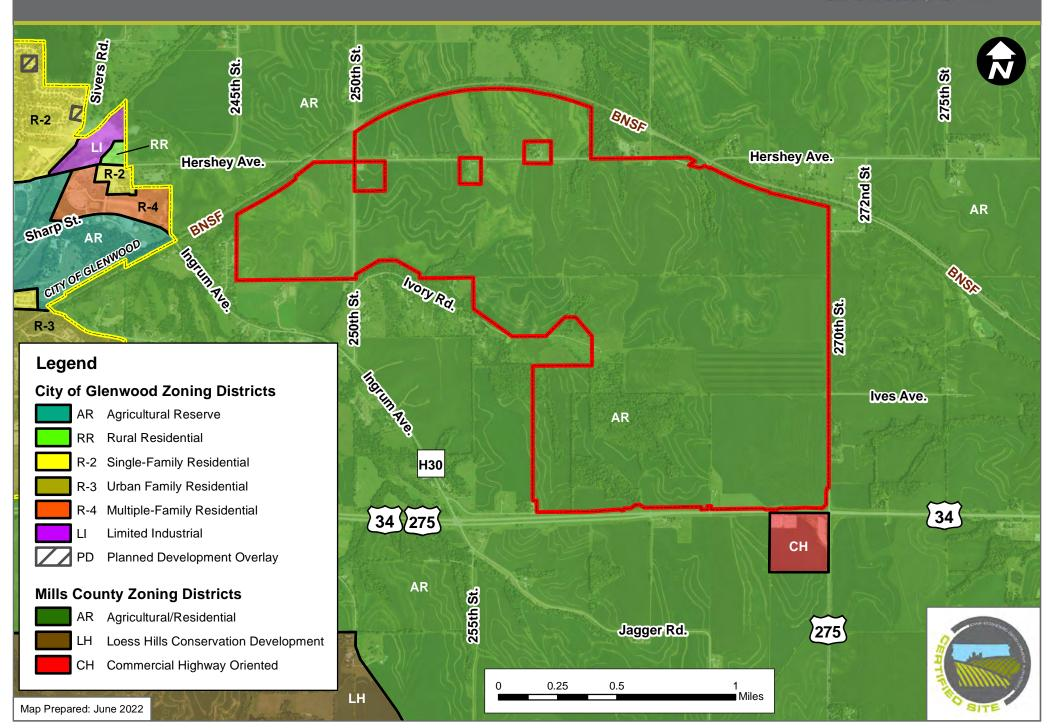




## MILLS CROSSING MEGA SITE GLENWOOD, IOWA - CURRENT ZONING MAP

(1,641.62 ACRES)





#### MILLS CROSSING MEGA SITE (1,641.62 ACRES) GLENWOOD, IOWA - FEMA FLOODPLAIN MAP



